## SDG Indicator 6.3.2 on ambient water quality

### **2023 Data Drive Updates**

**UNEP GEMS/Water** 





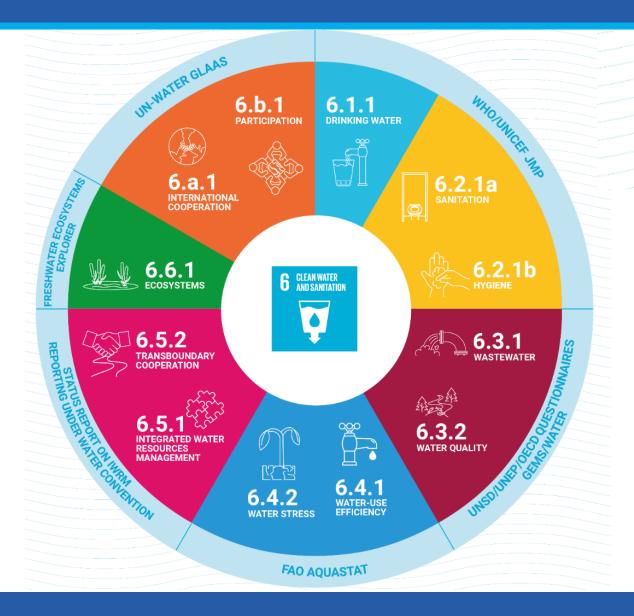
### Introduction

- Context
- Indicator recap
- Timeline
- 2021 Progress Report findings
- Updates
  - New SDG Water Quality Hub
  - Level 2 Reporting
- Summary
- Q&A Session





### SDG 6 indicators





























### Target 6.3 and Indicator 6.3.2

By 2030, **improve water quality** by reducing pollution, eliminating dumping and minimizing release of hazardous chemicals and materials, halving the proportion of untreated wastewater and substantially increasing recycling and safe reuse globally

- Indicator 6.3.1 Proportion of wastewater safely treated
- Indicator 6.3.2 Proportion of bodies of water with good ambient water quality






### Proportion of bodies of water with good ambient water quality

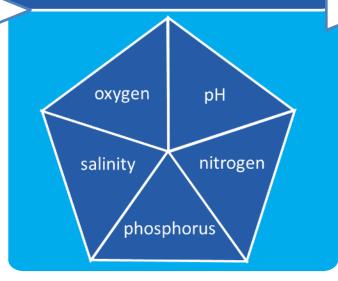
Waterbodies need to be defined within the country:

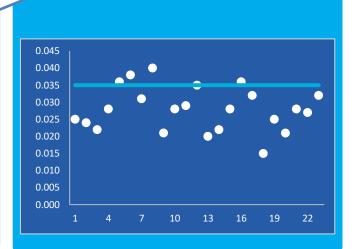
rivers,
lakes, and
groundwaters

Water quality is classified by comparing measurements with target values for specific parameters from specific parameter groups

Good water quality represents at least **80%** compliance of measurements with target values









### Level 1 and Level 2

Reporting Level	Level 1	Level 2
Data Collection	In-situ only	In-situ or remote
Data Type	Oxygen N Physico-chemical Salinity	Physico-chemical  Biological / Ecosystem  Pathogens
Data Source	National monitoring programme  Private sector  Citizen	National monitoring programme  Private sector  Private sector  Earth observation  Models





### SDG Indicator 6.3.2 - Timeline

2016 - Method development and testing 2017 - Global data drive 2018 – Progress Reporting 2019 – Feedback process and prepare for data drive 2020 - Global data drive 2021 – Progress Reporting 2022 – Feedback process and prepare for data drive

2023 – Global data drive (Deadline - Oct 1st)



### SDG Indicator 6.3.2 - Future

2024 – Progress Reporting

2025 – Feedback process and prepare for data drive

2026 – Global data drive

2027 – Progress Reporting

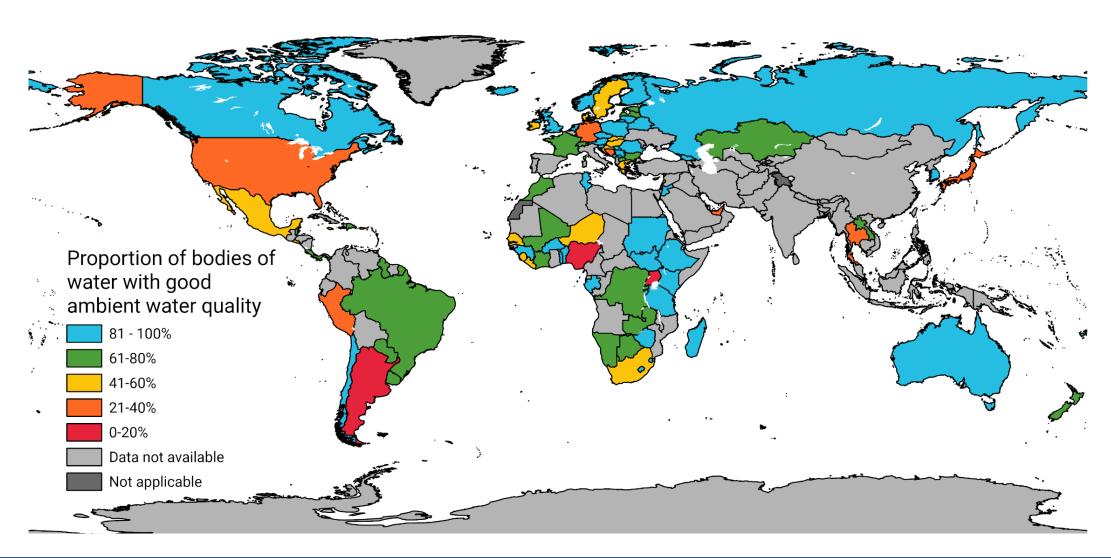
2028 – Feedback process and prepare for data drive

2029 – Global data drive

2030 – End of the SDGs



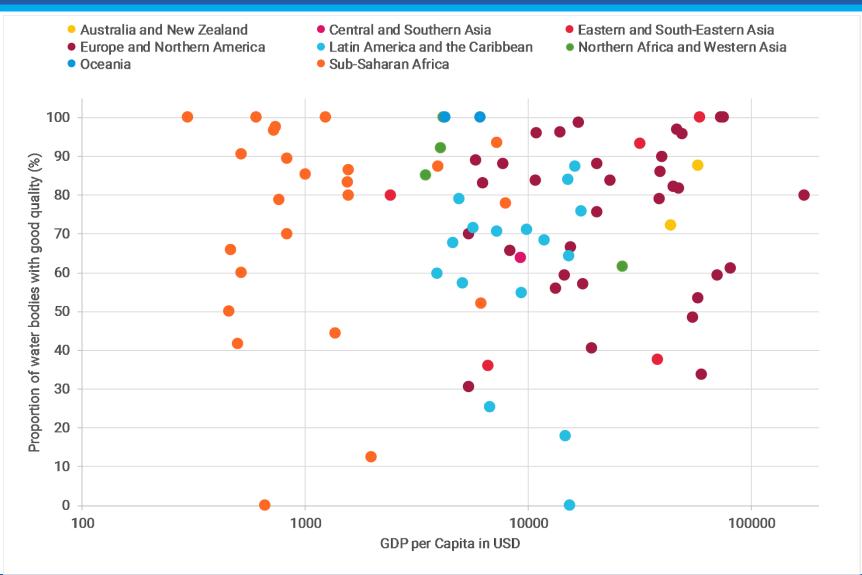
### SDG Indicator 6.3.2 - Latest Results





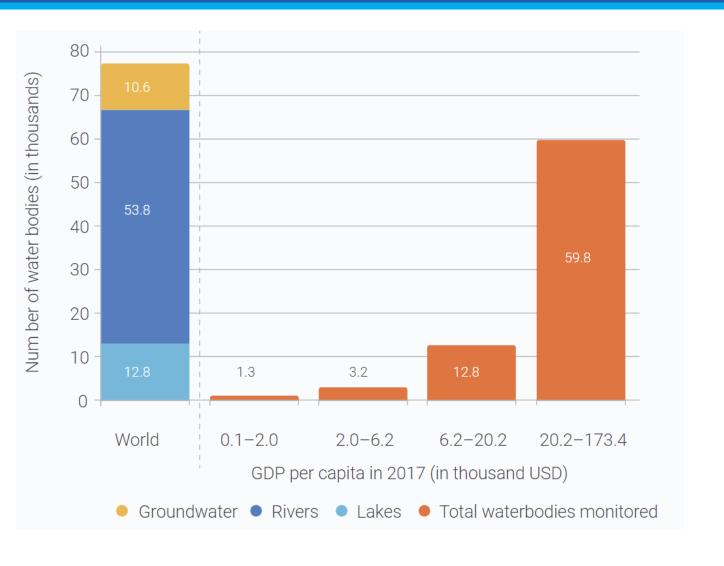
### Summary results from 2020 data drive

Good and poor water quality reported in all world regions






## Summary results from 2020 data drive







In low-GDP countries, there is an **urgent need** for **better data** on the **health** of rivers, lakes and groundwater





### **SDG Water Quality Hub**

SDG indicator 6.3.2 tracks progress towards SDG target 6.3. This target aims to improve water quality of rivers, lakes and aquifers globally.

This portal is designed for those tasked with reporting on this indicator for their country. It streamlines the reporting process, provides realtime feedback and insight into submissions, as well as information on the supports available.

The third global data drive is taking place in 2023. During previous drives of 2020 and 2017, 97 countries have reported on this indicator so far. Those countries, as well as those that report in 2023 are shown on the map.

Translate page to other languages





Sustainable Development Goal 6: Ensure access to water and sanitation for all.

SDG Target 6.3: By 2030, improve water quality by reducing pollution, eliminating dumping and minimizing release of hazardous chemicals and materials, halving the proportion of untreated wastewater and substantially increasing recycling and safe reuse globally.

SDG indicator 6.3.2: Proportion of bodies with good ambient water quality.



### Submit data for SDG indicator

Level 1 reporting focusses on the five core parameters. This is the same as that reported during previous data drives in 2017 and

Prepare for submission

### Submit data for SDG indicator

Level 2 reporting is optional and allows countries to report on water quality beyond the five core parameters of Level 1.

Prepare for submission

Summary results for current and previous reporting years.

### Support Available

Support is available to help with key aspects of the indicator

- Support platform
- Indicator calculation service
- · Establish target values Additional support

### **Important Concepts**



# Level 1 and Level 2 Reporting

Level 1 reporting covers the pressures on water quality that are relevant at the global scale, whereas Level 2 goes further and provides the opportunity to include information that relates to pressures of national or sub-national relevance.

Level 1 reporting is essential because it provides global comparability which is essential for all SDG indicators.

Level 2 provides this flexibility and makes it possible to make water quality information available through the SDG reporting framework.

National and subnational reporting

This indicator can be reported at three spatial scales: water body level, reporting basin district level (based on river basin delineations); or, at the national level.

If the water body or RBD levels are chosen, the national indicator will be calculated automatically.

Countries are encouraged to report at sub-national scales because national scores fail to provide insight into where water quality is improving or degrading within a country. Reporting at this finer resolution allows other data to be overlaid to provide greater insight into drivers of water quality and also, it allows transboundary water quality trends to be identified.



Water body definitions

SDG indicator 6.3.2 is relevant for rivers, lakes and aquifers.

It is these hydrological units which are classified as either good or not good water quality. Defining lake water bodies is realtively straightforward, whereas for rivers and aquifers the task is more difficult.



Indicator 6.3.2 uses a target-based approach to classify water quality. This means that the measured values are compared with numerical values that represent "good water quality".

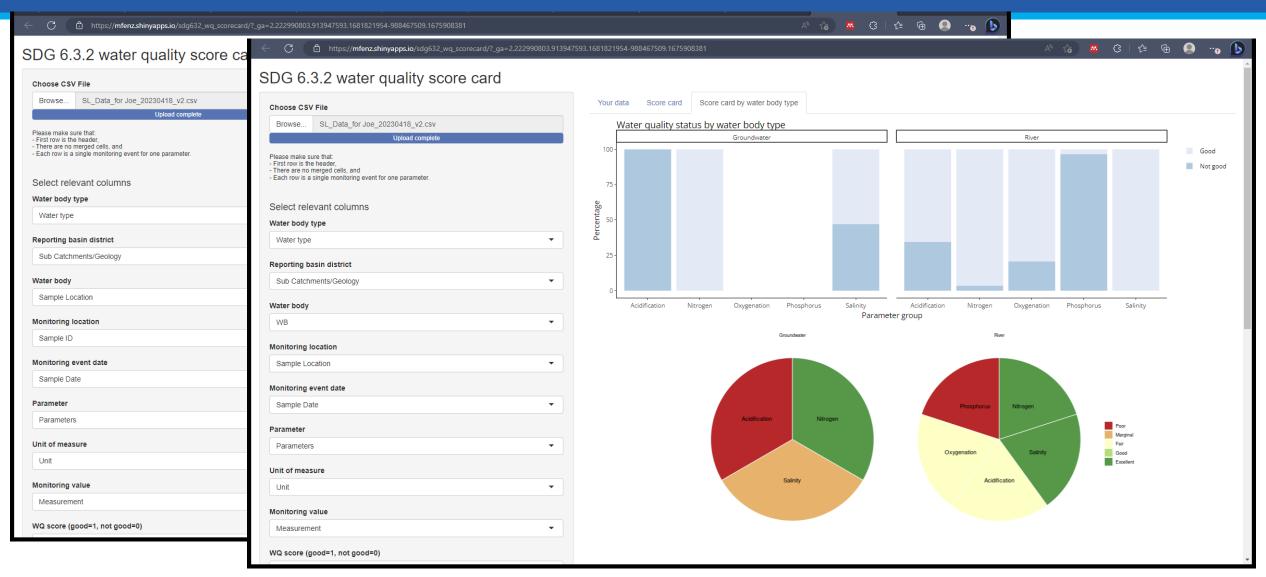




Completed -Feedback needed Automatic Capacity indicator calculation Progress made -**SDG WQ** No progress -Online Water quality data permission to share Hub needed contact info needed **Networking** Assessment facility tools Additional Progress made - needs to be data / information demand driven



## SDG Water Quality Hub – Scorecard



Map of reporting status

**Quick Start Guide** 

Submission preparation





Submission Results 2020 v

Sustainable Development Goal 6: Ensure access to water and sanitation for all.

SDG Target 6.3: By 2030, improve water quality by reducing pollution, eliminating dumping and minimizing release of hazardous chemicals and materials, halving the proportion of untreated wastewater and substantially increasing recycling and safe reuse globally.

SDG indicator 6.3.2: Proportion of bodies with good ambient water quality.





### Submit data for SDG indicator

Level 2 reporting is optional and allows countries to report on water quality beyond the five core parameters of Level 1.

Prepare for submission

Submit Level 2 Data

Summary results for current and Support is available to help with previous reporting years. Support is available to help with key aspects of the indicator

2017 Results 2020 Results Support platform
 Indicator calculation service

Establish target values
 Additonal support

Support Available

### **Important Concepts**



Level 1 reporting covers the pressures on water quality that are relevant at the global scale, whereas Level 2 goes further and provides the opportunity to include information that relates to pressures of national or sub-national relevance.

Level 1 reporting is essential because it provides global comparability which is essential for all SDG indicators.

Level 2 provides this flexibility and makes it possible to make water quality information available through the SDG reporting framework.

### National and subnational reporting

This indicator can be reported at three spatial scales: water body level, reporting basin district level (based on river basin delineations); or, at the national level.

If the water body or RBD levels are chosen, the national indicator will be calculated automatically.

Countries are encouraged to report at sub-national scales because national scores fail to provide insight into where water quality is improving or degrading within a country. Reporting at this finer resolution allows other data to be overlaid to provide greater insight into drivers of water quality and also, it allows transboundary water quality trends to be identified.

Read more

### 

SDG indicator 6.3.2 is relevant for rivers, lakes and aquifers.

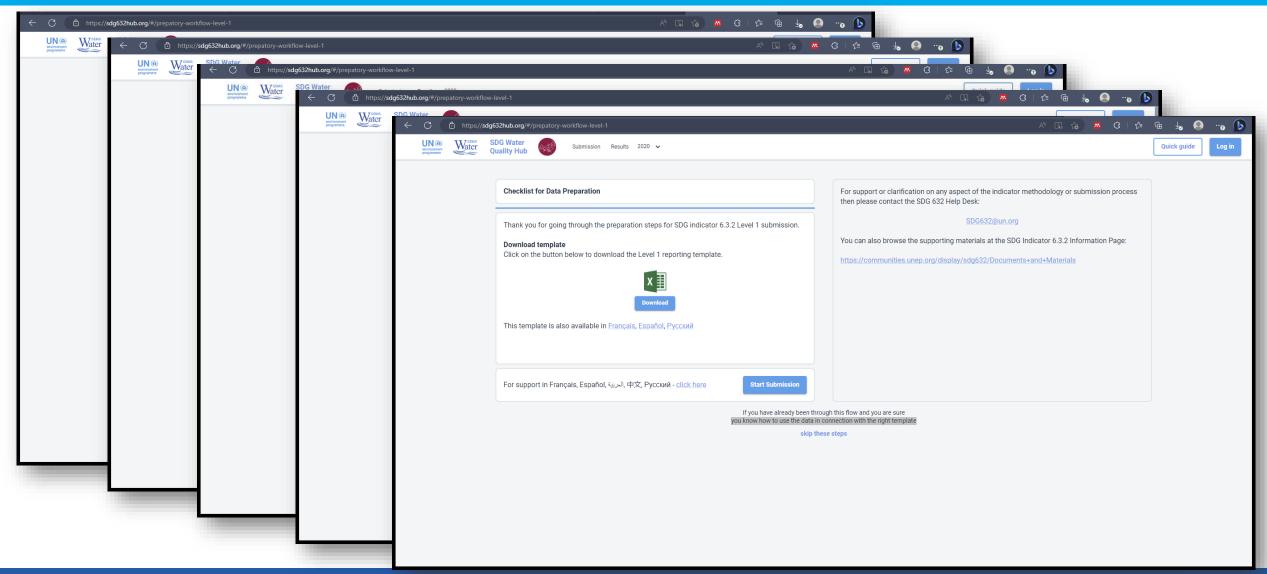
It is these hydrological units which are classified as either good or not good water quality. Defining lake water bodies is realtively straightforward, whereas for rivers and aquifers the task is more difficult.

### Target-based approach to classify water quality

Indicator 6.3.2 uses a target-based approach to classify water quality. This means that the measured values are compared with numerical values that represent "good water quality".

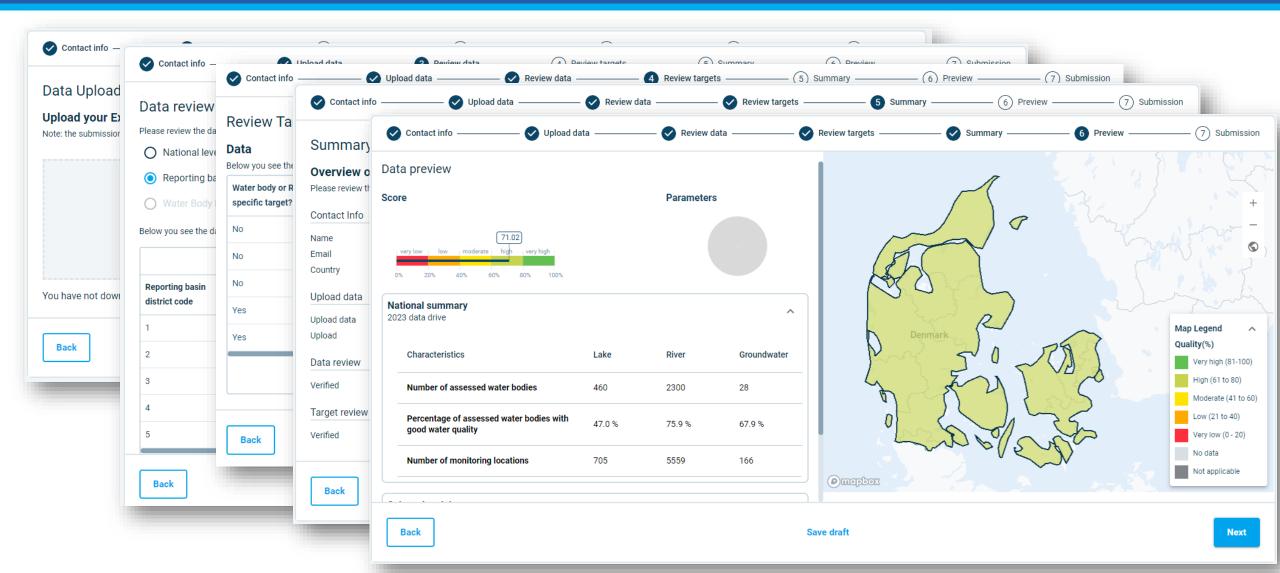
Show more

## SDG Water Quality Hub – Prepare for Submission





### SDG Water Quality Hub – Submission Process

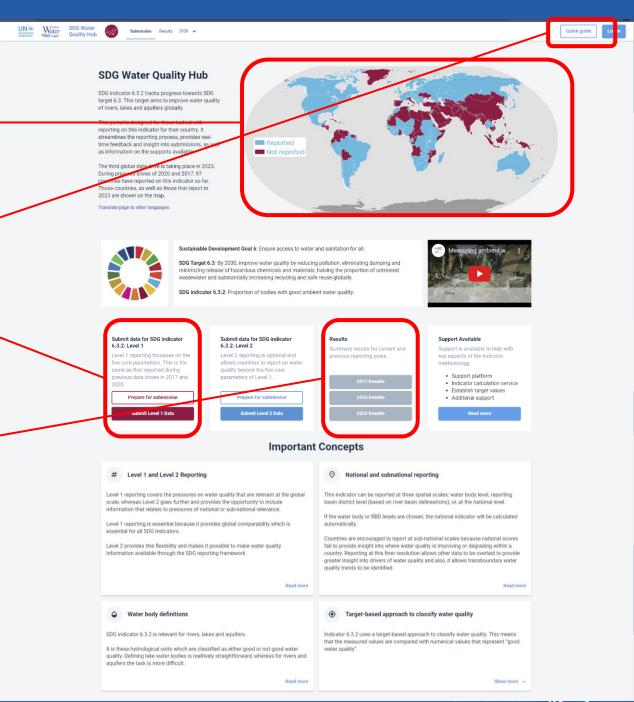


Map of reporting status

Quick guide

Submission preparation

Results pages

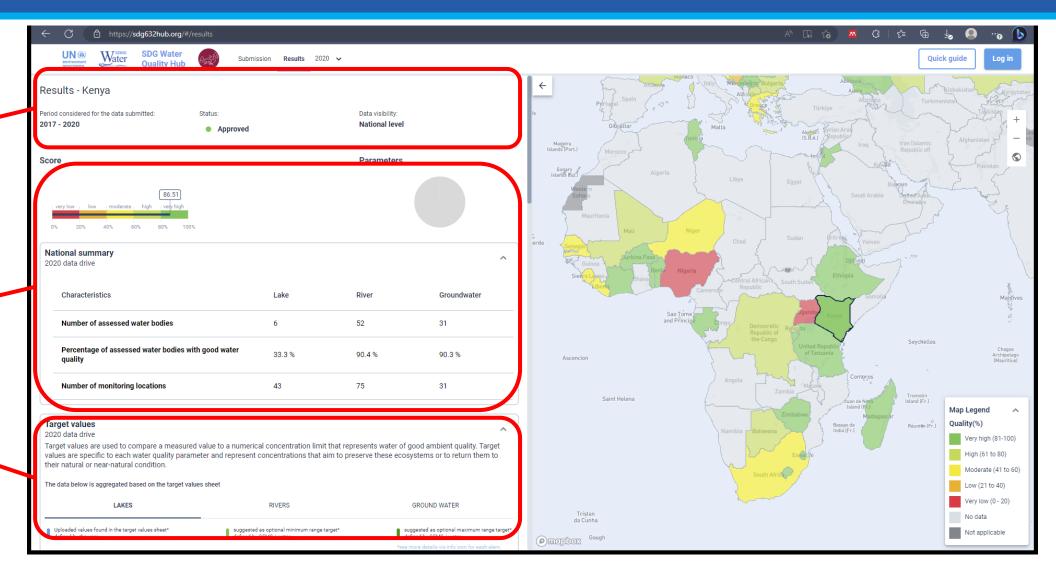


## SDG Water Quality Hub – Results

Submission info

National summary info

Target value info





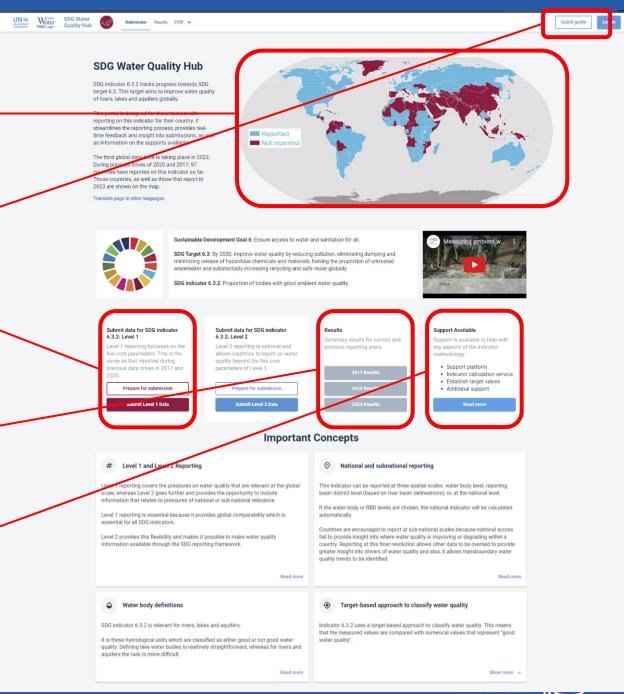
Map of reporting status

Quick guide

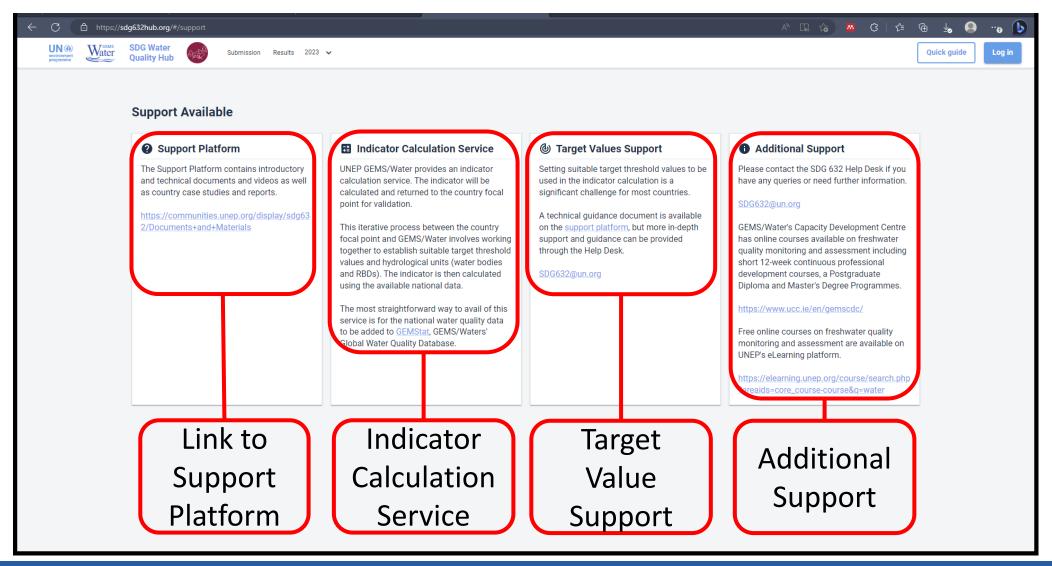
Submission preparation

Results pages

Link to supports page



### SDG Water Quality Hub – Support





Map of reporting status

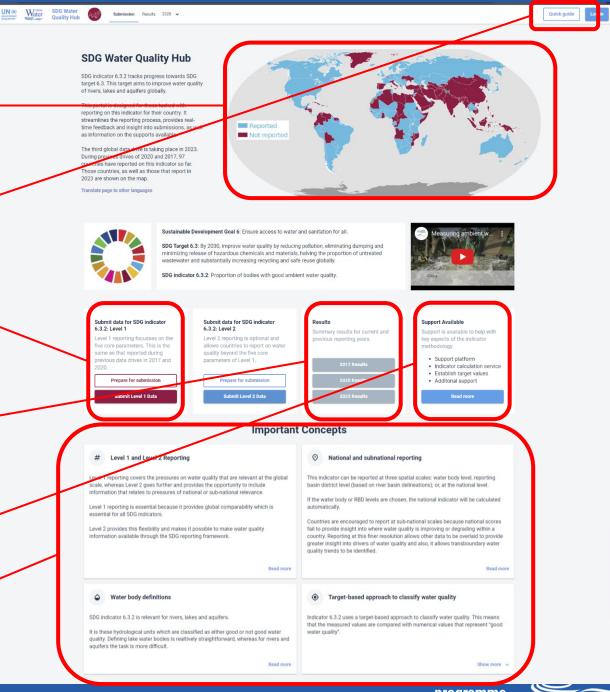
Quick guide

Submission preparation

Results pages

Link to supports page

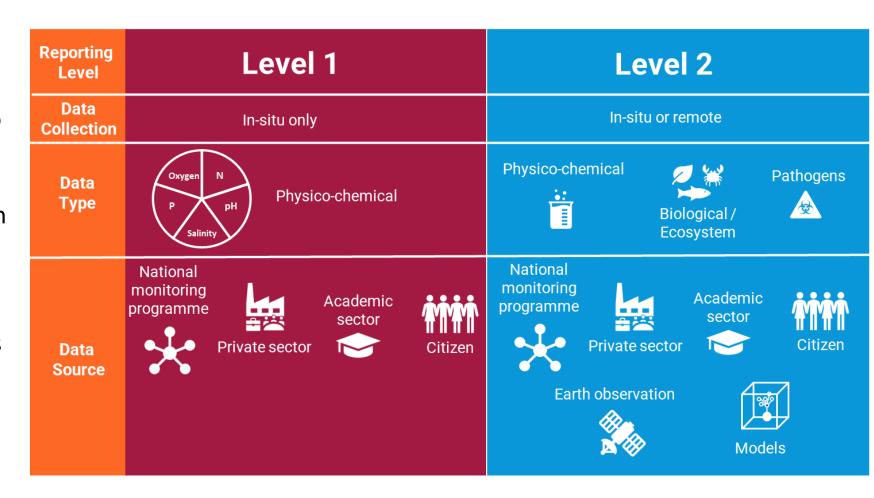
Important concepts



### Level 2 Reporting

### **Summary**

- Optional
- 2023 first time countries asked to report at Level 2
- Separate reporting template
- Undertaken either in parallel or in sequence to Level 1 reporting
- Flexible by design
- Developed in response to feedback received from countries
- New technical document







### What is Level 2 Reporting?

# Level 1

maintains the global comparability

covers the parameters that are relevant at the global scale

it is limited in scope and cannot represent all pressures to freshwater quality

# Level 2

provides the opportunity to report any water quality data

to report on parameters and using approaches that match national capacity

provides the flexibility to report beyond Level 1

and to focus on water quality issues that may be significant locally, nationally or regionally



### What is Level 2 Reporting?

# Level 1

maintains the global comparability

covers the parameters that are relevant at the global scale

it is limited in scope and cannot represent all pressures to freshwater quality

# Level 2

provides the opportunity to report any water quality data

to report on parameters and using approaches that match national capacity

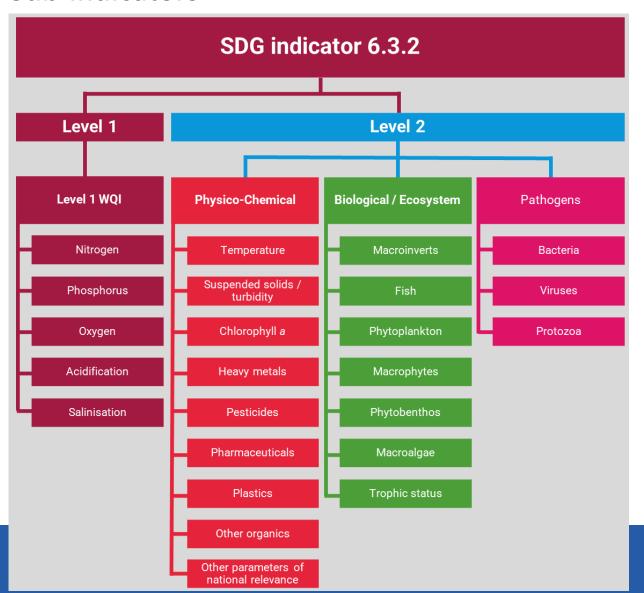
provides the flexibility to report beyond Level 1

and to focus on water quality issues that may be significant locally, nationally or regionally

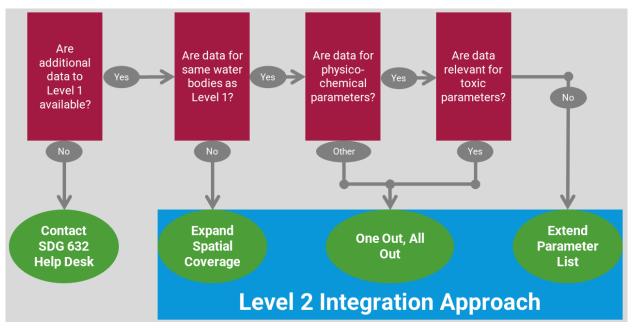


### **Level 2 Concepts**

### **Sub-indicators**



### Different approaches to integration





### Summary

- 2023 Data drive launched
- Reporting deadline October 1<sup>st</sup>
- 97 countries reported, low-income countries report on far fewer water bodies
- New SDG Water Quality Hub is available
- Countries have option to report at
   Level 2 for first time





### **Questions or clarification?**



# Thank you

### **Further info:**

- Latest progress report: https://www.unwater.org/publications/progress-on-ambient-water-quality-632-2021-update/
- Contact: <u>SDG632@un.org</u>
- SDG Water Quality Hub: https://sdg632hub.org/



